

Applications for iOS & Android Smartphone or tablet

Bring Idus With you



Features

Create tasks

Handle tasks

Finalize tasks

Upload photos of visible flaws

Tag objects in Google Maps and receive GPS coordinates

For both

iOS and Android



Online/Offline

Work offline

Automatic sync when connected

Sync by command

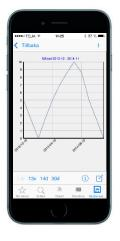
Idus Apps

Idus Applications



Idus

- ✓ Use barcodes and QR codes.
- ✓ Search functions.
- ✓ Filtration. Receive the *right* information at all times.
- ✓ Find objects with GPS.
- ✓ Possible to double click



Rounds

- ✓ Type value
- ✓ Signals
- ✓ Reports
- ✓ Auto generate
- √ Finalize



Value Registration

- ✓ Add notes
- ✓ Values
- ✓ Signals
- ✓ Barcodes
- ✓ History





Create new tasks



Create tasks wherever you are

With your Smartphone or Tablet





You can choose to create reports, work orders or register completed tasks directly.

Scan objects with QR codes or barcodes.

Take photos with your device and attach them to your report/work order.

In tasks you can take notes, fill in class code, maintenance code, status, priority and estimated time that the tasks might require.

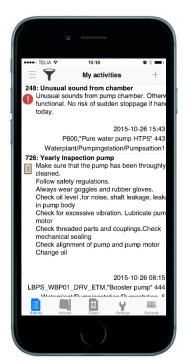
You can use mandatory fields so that everyone works in the same manner.

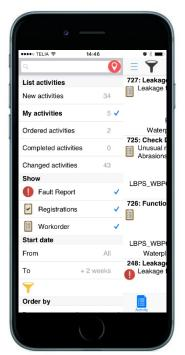


Handle your current tasks



Handle tasks directly assigned to you and your department





Assort the tasks you want to see. The filters will ensure that you'll only get the right information.

Choose a task to work with. It's possible to open tasks, insert information, saving and later continue to handle the same task.

Sign out materials directly from the storage whilst handling a task. (If they're connected in Idus maintenance system.)

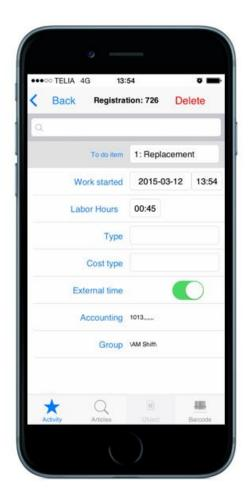
Register a fault report or create a fault report from a work order.







Finalize tasks on the spot when the job is done.



To get the job documented in Idus you can do an immediate registration which is the fastest option.

Register elapsed time directly in the app and link expenses to the related account.

The camera on your device can be used on all tasks.





Tag objects with GPS coordinates to find them easily

This function is very beneficial when objects aren't located in a single area.



Through Google Maps you can tag your current position so that every object gets its own GPS coordinates.

GPS coordinates are visible on the object card in Idus maintenance system.



Storage App



Storage App


- ✓ Deliveries
- ✓ Withdrawals
- ✓ Barcodes
- ✓ Storage management



Work online & offline

With or without internet connection.

Internal database to enable working offline and then sync the information when online.



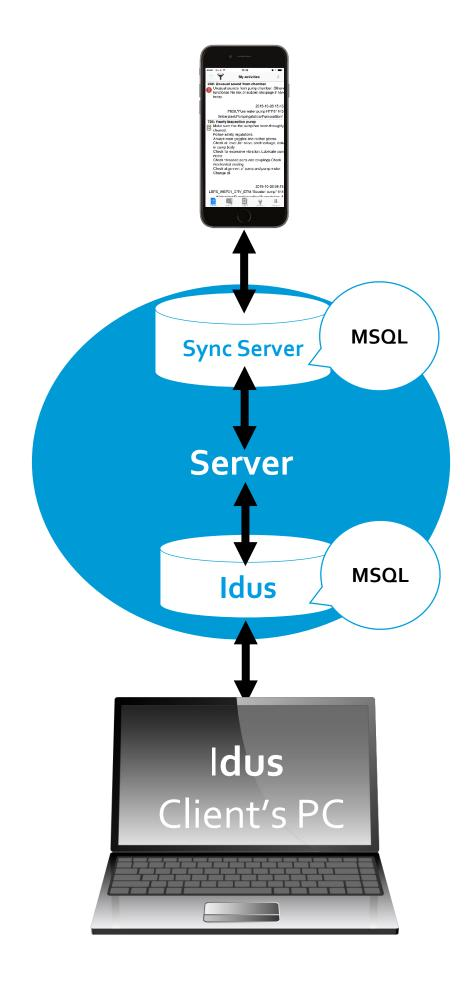
Wherever you are you can work with the app, either online or offline.

The app will download all tasks to your device. The information will be synched as soon as your device receives internet connection.

This grants you constant access so to your tasks so that you can finalize them on the spot.



Link between Idus APP & Idus database





Contact us for further information

We will gladly answer any of your questions www.idus.se info@idus.se

